



doi: 10.24425/118746

Trash on Arctic beach: Coastal pollution along Calypsostranda, Bellsund, Svalbard

Marek Wojciech JASKÓLSKI^{*1}, Łukasz PAWŁOWSKI¹, Mateusz Czesław STRZELECKI¹, Piotr ZAGÓRSKI² and Timothy Patrick LANE³

¹ Institute of Gegoraphy and Regional Development Geography, University of Wrocław, pl. Uniwersytecki 1, 50-137 Wrocław, Poland

² Faculty of Earth Science and Spatial Management, Maria Curie-Sklodowska University, Al. Kraśnicka 2cd, 20-117 Lublin, Poland

³ School of Natural Sciences and Psychology, Liverpool John Moores University, Byrom Street, Liverpool L3 3AF, United Kingdom

* corresponding author <marek.jaskolski@uwr.edu.pl>

Abstract: Beach pollution is one of the most common hazards in present-day anthropogenic environments. Even in the remote Svalbard Archipelago, pollution impacts the beach system and can pose environmental threats. The significant increase in human activity observed in Svalbard over the last 20–30 years has resulted in a visible change in the amount of coastal pollution. A 5 km long transect of modern beach developed along Calypsostranda (Recherchefjorden, Bellsund) was surveyed in the summer of 2015 in order to characterize the beach pollution. During the survey 296 pieces of trash were found on beach surface. 82% of found trash was plastic, followed by glass (8%), and metal (5%). The comparison with previous pollution survey showed the significant increase of plastic waste in local beach environment. Similar problem has been recently recorded in other parts of Svalbard suggesting an urgent need for coastal pollution monitoring.

Key words: Arctic, Spitsbergen, beach pollution, plastic trash, human impact.

Introduction

Climate change resulting from anthropogenic pressure is causing rapid warming and associated melting of ice and thawing of permafrost in the Arctic (IPCC 2015). The Arctic is increasingly becoming an area of interaction of scientific, political, economic and ecological interest. The economic opportunities leading to increase human activity in the Polar Regions come with high risks for the Arctic's ecosystems. Arctic region is inhabited by about 4 million people (Bogoyavlenskiy and Siggner 2004; Duhaime *et al.* 2004) with the vast majority

of human activity concentrated along the coast. The last report on the state of the coast of the Arctic highlighted the role of the coastal zone, which is consider to be the place where serious environmental changes have a direct impact on the Arctic communities (Forbes 2011). Intensified coastal hazards (*e.g.*, storms, erosion, flooding) directly threaten the communities living in the Arctic coastal zone, hindering planning of new infrastructure (*e.g.*, Andrew 2014; Jaskólski *et al.* 2018).

Previous Arctic coastal hazard studies have focused on climate change induced processes such as coastal erosion, sea level rise, storm intensity activity, and the disappearance of sea ice (e.g., Reimnitz and Maurer 1979; Kobayashi 1985; Héquette et al. 1995; Kobayashi et al. 1999; Leont'yev 2003; Prno et al. 2011; Overeem et al. 2011; Lantuit et al. 2012; Ravens et al. 2012; Vermaire et al. 2013; Overduin et al. 2014). Surprisingly, little attention has been given to the direct impact of human activity on Arctic coastal system coasts, as well as to the question of how human presence can alter the fragile Arctic environment, especially in the case of waste management from tourism and fishing activities. At present, Arctic beaches are full of a variety of waste materials, from fishing nets to industrial trash like machine elements and construction rubble (e.g.,IPCC 2015; Jaskólski et al. 2017; Węsławski and Kotwicki 2018). The aquatic pollution goes back to the beginning of the history of human civilization. But since the widespread development and use of plastic, which is the largest part of waste and causes visible environmental pollution, the problem received attention from the government and scientist (Islam and Tunaka 2004).

According to the Governor of Svalbard, Environmental Protection Fund Reports, and local Svalbard press, the plastic pollution at Svalbard is a significant threat for the environment, especially for Svalbard fauna (Sysselmannen 2012a; Stange 2015; Icepeople 2016a, 2016b). During yearly clean up initiative the Svalbard inhabitants are collecting averagely *ca*. ~90 m³ of waste (Oceanwide Expedition 2016; Icepeople 2017a, 2017b, 2017c), only in the period 2000–2015 about 1593 m³ of trash have been removed from beaches (Palm 2015; Icepeople 2015a, 2015b).

The aim of this study is to characterize the current state of beach pollution developed along Calypsostranda in Bellsund and to compare the degree of beach pollution with the results of the first survey carried out in 1993 (Czubla 1994).

Study area

An inventory of beach pollution was completed along the Calypsostranda (Recherchefjorden, Bellsund), in the vicinity of the Maria Curie-Skłodowska University Polar Station (UMCS Polar Station) – at Calypsobyen which is located in South Spitsbergen National Park (Fig. 1A). The park was opened in 1973 and includes Wedel Jarlsberg Land, Torell Land and Sørkapp Land and aims

- www.czasopisma.pan.pl



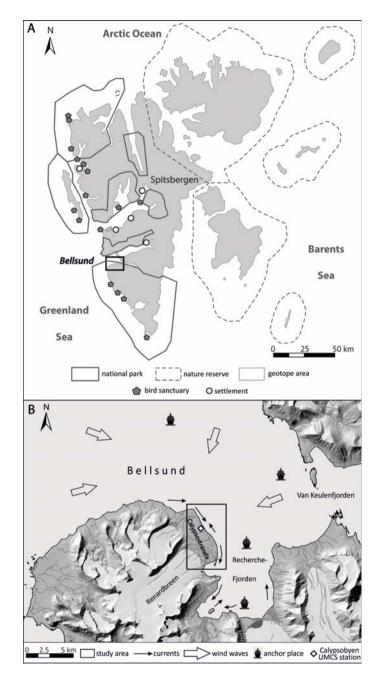


Fig. 1. Protected areas and national parks on the Svalbard archipelago (**A**) after Lier *et al.* (2010) and location of the study area (**B**) at Calypsostranda, Southern Bellsund, based on Zagórski *et al.* (2013) as well as shapefile and DEM from Norsk Polarinstitutt (Digital Elevation Model available at npolar.no).



to protect plant and animal life (Lier *et al.* 2010). It is a part of network of seven national parks, six nature reserves, 15 bird sanctuaries, and one geotope protection area that are functioning in Svalbard archipelago (Fig. 1A). The total protected areas at Svalbard amounts to about 39 800 km² of land and 78 000 km² of territorial waters (Lier et al. 2010). The area around UMCS Polar Station and the Station itself are popular tourist destinations. According to Governor's Office, the Bellsund region was visited around 1642 times by various touristic and scientific groups in just a single year of 2015 (Sysselmannen 2015). Currently, the beach is cleaned every summer by UMCS Scientific Expeditions, but the amount of trash is increasing every season (Head of CALYPSO station - personal communication).

The survey covered a 5 km long section of gravel-dominated beach system between Renardodden and the Josephbukta (Fig. 2) located in the position of the previous survey, completed in 1993. The local tidal range is ~ 1.7 m, the dominant wind direction is E and NW (Fig. 1B). Southern Bellsund is characterized by an unstable configuration of ocean currents (Zagórski et al. 2013). Local longshore drift is dependent on wave activity, and the diagonal approach of oceanic waves is responsible for the development of local currents of longitudinal directions, NNW-SSE along the shore of Calypsostranda (Zagórski et al. 2013). The complexity of ocean current flows is also associated with fjord morphology (Zagórski et al. 2013). Short waves from NE developing in Van Mijenfjorden are responsible for undercutting the cliffs of Skilvika. In the vicinity of the cliffed coast of Skilvika, the ocean currents splits, with the stronger (high wave energy) current, consistent with the dominant wind direction, flowing westwards and the counter (weak wave energy) current, flowing eastwards along the eastern coast of Skilvika towards the Renardodden. Around the cape a counter current crashes with a strong SE-NW current flowing along the Calypsostranda associated with short and high waves coming from the Van Keulenfjorden (Zagórski et al. 2013). As a result Renardodden is systematically prograding (Zagórski 2011), and developing beach system is fed also by trash pollution. The influence of warm West Spitsbergen Current and operation of long-fetch waves developed in Greenland Sea determinate that the western, open coasts of Spitsbergen are predominantly ice free. But it should be noted that any time of the year, Bellsund can be filled with drifting ice, transported by ocean currents. In case of such situation, the ice floes, growlers pushed by tidal currents fill even the most distant sectors of Bellsund fjords (Zagórski et al. 2013).

According to Zagórski (2011), between 1936 and 2007, the northern part of analyzed coast was characterized by coastal progradation ca. 20-30 m, whereas the southern part of coast (from Renardbreen outwash plain to Josephbukta) has been eroded by up to 60 m. The transport of coastal sediments is controlled by alongshore current from the entrance of Recherchefjorden towards the inner part of the fjord (Zagórski 2011). Beach forming material is delivered form three





Coastal pollution along Calypsostranda




Fig. 2. Distribution of pollutions along Calypsostranda beach, based on air photo from 2011 - Norwegian Polar Institute. Inset photos: studied beach system at Renardodden (**A**), in the vicinity of UMCS polar station (**B**), and in Josephbukta (**C**); all photos taken in 2015 by M. Strzelecki.

main sources (see Fig. 2 for locations): (i) coastal erosion of Skilvika coast, Renardodden and terminal moraine of the Renardbreen, (ii) fluvial transport from catchments of Scottelva, Tyvjobekken and local ephemeral streams, and (iii) storm reworking of nearshore sediments.

Methods

In summer 2015, Calypsostranda beach was mapped in order to prepare the inventory of beach pollution. The inventory focused on the determination of dominant type and weight of trash found in modern beach environment. Every piece of trash found between water line and the first storm ridge (also buried in storm ridge), was weighed, photographed, described, and classified. Position of trash were marked usinghand-held GPS with horizontal measurement error ~5 m. The study was designed in order to show contemporary beach pollution and provide a reliable comparison with the results of other Arctic beach pollution surveys, hence the trash inventory was limited to the strip of coast between the swash zone and active storm ridge. All trash pieces were collected between 24th and 25th of August 2015. Firstly, located trash material was photographed using a reference wooden scale frame with the parameter 50×50 cm. Then, the trash



material was collected, dried and cleaned, extra care was exercised to prevent breaking any trash piece to small pieces and weighted. For weighing, we used a GDEALER Digital Scale with 5 kg capacity and division of 0.1oz/1g, while for lighter pieces and PCE weighing hook scale with a weight range from 5 to 20 kg for heavier sample pieces. After weighting, the samples were visually sorted by category of the material and potential origin.

Results

179 pieces of garbage were localized during our survey along \sim 5 km long and 12 m wide beach section (Fig. 2). In addition 117 plastic (fastening) strips (no GPS tracked) were counted, making the total amount of waste 296 units.

The largest group of tracked waste was of plastic origin, accounting for 82% of the analyzed population (Fig. 3). The remaining waste was composed of glass, metal, paper, and others, all together accounting for only 18%. Overall, 117 plastic strips, 63 plastic bottles, and 15 fishing lines/nets were inventoried (Table 1).

Weight of found waste ranged from 0.05 kg to 16 kg. The lightest of rubbish were plastics sticks, bottle tops and pieces of boxes while the heaviest: ropes, fishing nets and containers (Fig. 5). The lightest elements (<0.01 kg) constitute the largest group of pollution (Fig. 4). Group to 0.01 kg, consists of 122 units and was 41% of the population. The second largest group of 55 items (19%) consists of waste between 0.1 kg and 0.5 kg. We have found small number of elements heavier than 0.5 kg: 10 elements in 0.5–1 kg; 3 elements in 1–2 kg; 4 elements (petrol cans) in 2–5 kg; 2 elements (oil cans) in 5–10 kg; and 3 elements (ropes) in the weight group above 10 kg .

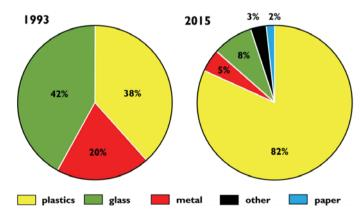


Fig. 3. Percentage (amount) of different types of trash material polluting Calypsostranda in 1993 – 114 pieces in total (Czubla 1994) and in 2015 – 296 pieces in total.





Coastal pollution along Calypsostranda

Table	1

	C	1 1 1	. 1		. 1		•	2015	T D	. 1	C	C' 1 '	· · ·	
Vnes	ot	localized	trashes	on	study	area	111	2015	H	stands	tor	tishing	industry	origin
1,000	O1	IOcullLou	ti ubiieb	on	Study	urvu	111	2015.		Stunds	101	manna	maastry	ongm.

Material	Туре	Amount	Population share [%]	Weight [kg]	Weight share [%]
	strips (F)	117	39.5	0.82	0.8
	bottles	63	21.3	4.77	4.3
	jerrycans	6	2.0	22.29	20.5
Plastics	fishing nets, ropes (F)	15	5.1	33.51	30.7
Plastics	foil	6	2.4	0.97	0.9
	pipes	6	1.7	7.79	7.1
	floats (F)	3	1.0	1.07	1.0
	other	26	8.8	8.71	8.0
	bottles	19	6.4	6.43	5.9
Glass	jars	5	1.7	1.06	1.0
	bulbs	1	0.3	0.03	0.0
M (1	cans	11	3.7	2.32	2.1
Metal	buoys (F)	3	1.0	16.59	15.2
Paper	pieces of paper	5	1.7	0.34	0.3
	gloves	3	1.0	0.06	0.1
Other	boots	6	2.0	1.96	1.8
	rag	1	0.3	0.28	0.3

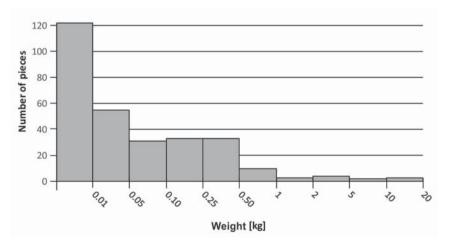


Fig. 4. Weight ranges of trash collected along Calypsostranda in summer 2015.

- www.czasopisma.pan.pl



Fig. 5. Examples of trash found on Calypsostranda (all photos taken by M. Jaskólski in 2015). \mathbf{A} – oil/petrol can; \mathbf{B} – plastic container; \mathbf{C} – hard plastic containers and fragments; \mathbf{D} – plastic pipe; \mathbf{E} – fishing nets; \mathbf{F} – strong plastic foil/tarpaulin; \mathbf{G} – light plastic bottles and caps; \mathbf{H} – ropes; \mathbf{I} – plastic foil.

The waste found along Calypsostranda was classified in two source groups. The first group is local/regional waste from tourism and industrial fishing. The second group represents waste that was most probably generated in remote areas *e.g.*, Europe or Asia, and before redistribution along Calypsotranda by local current circulation (Fig. 1B) was delivered to Svalbard by sea-ice and main ocean currents (West Spitsbergen Current).

Discussion

The worldwide production of plastic, has expanded from the total 1,5 million tons since the beginning of production in 1950, to over 300 million tons in 2013 (Seltenrich 2015; Urbanek *et al.* 2017). According to the World Bank data, each year approximately 1.4 billion tons of trash are generated, 10% of which is plastic (Browne *et al.* 2011; Hoornweg and Bhada-Tata 2012; Seltenrich 2015; Fok *et al.* 2017). Plastic items make also 50–80% of waste that is stranded on beaches,

floating on the sea surface, or resting at the seabed (Zarfl and Matthies 2010). It is widely accepted that plastic pollution has a negative impact on the ecological processes. For instance, plastic ingestions by seabirds may reduce their growth and affect dietary efficiency (Provencher et al. 2010). Degraded plastics (PCB's, HCH, DDT) have very significant impact on the marine food chain, well documented by accumulation of xenobiotic compounds in all forms of aquatic ecosystem (Islam and Tunaka 2004; Wright et al. 2013). This is also the case of high latitude seas and coastal environments. For instance, zooplankton and fish found in almost every part of Arctic Ocean are contaminated with plastic degradation products (Islam and Tunaka 2004; Wright et al. 2013), and plastic pollution is thought to be responsible for re-productive failure of the common seal (*Phoca Vitulina*) or higher mortality and defectiveness of fish and bird eggs and embryos (Islam and Tunaka 2004).

Currently, the plastic flux to the Arctic Ocean is estimated to 62,000--105,000 tons per year (Zarfl and Matthies 2010). Most of the recent studies suggest that trash is transported into the Arctic by ocean currents (Barnes and Milner 2005; Tekman et al. 2017). Cózar et al. (2017) found that the poleward branch of the Thermohaline Circulation transfers floating debris from the North Atlantic to the Greenland and Barents seas, which act as a dead end in this plastic conveyor belt. In our opinion, Svalbard, thanks to its location at the junction of major oceanic and atmospheric fronts in European Arctic, is perfectly situated to investigate the scale and mechanisms of coastal pollution.

Beach pollution along Calypsostranda in 1993 and 2015. — The increase in plastic and general pollution of Arctic coastal environment has been also detected in our case study. In comparison to the state of beach mapped in year 1993 (Czubla 1994), our study indicates that there has been a significant (by 500% in numbers) increase in beach pollution by plastic trash (Fig. 3). We observed that nearly half of the share of glass, and about a quarter of metal pollution has decreased, explained by the increase of plastic in common daily use (~8300 million metric tons of virgin plastics produced to date) and the supersession of more expensive metal and glass by plastic (Geyer et al. 2017).

About 2% of trash found in 2015 consisted of paper, so we argue that paper and cardboard are of regional origin as they were not able to resist long transport distances. The surface current circulation pattern also favours regional pollution source from fishing anchorage sites (Fig. 1B). Another indicator for regional pollution, mainly fishery source, is the character of trash typical for fishing industry e.g. fishing nets, ropes, floats and buoys. This was also confirmed by Svalbard community observation (Stange 2015; Icepeople 2016a). Similar remarks about the source of beach pollution in northern Svalbard were also made by Bergmann et al. (2017). The main berth and anchorage places for fishing vessels in Bellsund are located in the vicinity of our study site, which explains relatively high level of fishing trash pollution along the Calypsostranda beach.



Pollution of Calypsostranda in comparison with other Svalbard sites. - Recently, during the Polarstern Expedition 2016 and The Plastic Project Sv Antigua expedition by the Alfred Wegener Institute in 2016 (Bergmann et al. 2017), similar measurements were made as part of a pilot Citizen Science Project about the pollution of the Arctic by humans. In addition to counting and tracing of floating garbage, the expedition participants weighed, counted and classified garbage on the beaches of Spitsbergen. Comparison of our data with the published results (Lutz 2016), showed that the amount of garbage found in our study site was lower than the lowest average detected by Polarstern Expedition (8–43 kg per 100 m). Approximately 109 kg of trash was found along ca. 5 km long beach segment (~ 2.2 kg per 100 m). The smaller then average amount of trash scattered along Calypsostranda could be explained by the distance of the study area from human settlements and limited access to South Spitsbergen National Park, and most of all every-year cleaning of the beach by UMCS polar expeditions members.

How we can reduce the problem of beach pollution in Svalbard. — Given that the study area is located in national park and the biggest pollutant is plastic that has a long period of decay and a very negative impact on the environment, it is necessary to consider the effectiveness of the protective function of the park.

According to the operating regulations relating to persistent, bioaccumulative and toxic substances, waste, waste water and waste management fees in Svalbard (e.g., Chapter III; section 7 waste prohibition against littering, etc. and section 8. clean-up operations) as well the act relating to the protection of the environment in Svalbard (e.g., Section 71; waste) there are legal bases to enforce entities that generate pollution to clean up (Sysselmannen 2012b, 2012c).

It is clear that the main problem is not the lack of regulations, but the deficiency of executives, who should search for sources of pollution and monitor the coast sections particularly vulnerable to pollution. It is necessary to consider the restrictions on anchoring at a short distance from the protected areas as the $\sim 40\%$ of found trash were most probably of local origin. According to the classification of the sensitivity of the coast for potential oil spills (Wesławski et al. 1997), Calypsostranda area is very sensitive to such a threat and this could be an additional argument to regulate the operation of certain type of ships in the vicinity.

In the scenario of further tourism growth in Svalbard, it is necessary to tighten restrictions on import of certain packaging materials to the archipelago and improve waste disposal policies in Svalbard towns and research bases. It is also necessary to strengthen the media campaign awareness for tourists visiting Svalbard about the waste management and negative effects of littering. Introduction of pollution fees for residents and visitors may be a new way of funding clean-up actions and information campaigns, which for now seems as the fastest way for limiting amount of litter resident on Svalbard's beaches/coast.

Coastal pollution along Calypsostranda

Conclusions

This paper provided a new insight into beach pollution on Svalbard. Based on the results of this survey, we draw the following conclusions: (i) the most common type of pollution found along Calypsostranda beach system in the summer of 2015 was plastic waste of fishing origin; (ii) we observed an almost 500% increase of plastic pollution of local beach system in comparison with 1993 survey by Czubla (1994); (iii) in comparison with the results of Polarstern Expedition in 2016, Calypsostranda is less polluted then other coastal areas of Svalbard; and (iv) there is a need for regular monitoring of coastal pollution and organized clean up actions along Svalbard beaches.

Acknowledgments. — This paper is a contribution to the Foundation for Polish Science HOMING PLUS grant no. 2013-8/12: 'Assessment of impact of coastal hazards on scientific and community infrastructure in polar regions using remote sensing, geoinformation and new geomorphological mapping methods'. We thank two anonymous reviewers for their very thoughtful and constructive comments, which significantly improved the manuscript. We also thank colleagues from University Centre in Svalbard for logistical support during the fieldwork. Matt Strzelecki is also funded by the Ministry of Science and Higher Education Outstanding Young Scientist Scholarship and National Science Centre Postdoctoral Fellowship FUGA. Piotr Zagórski has been supported by National Science Centre grant No. 2013/09/B/ST10/04141.

References

- ANDREW R. 2014. Socio-economic drivers of change in the Arctic. *AMAP Technical Report No. 9*, Arctic Monitoring and Assessment Programme (AMAP), Oslo: 33pp.
- BARNES D.K.A. and MILNER P. 2005. Drifting plastic and its consequences for sessile organism dispersal in the Atlantic Ocean. *Marine Biology* 146: 815–825.
- BERGMANN M., LUTZ B., TEKMAN M.B. and GUTOW L. 2017. Citizen scientists reveal: Marine litter pollutes Arctic beaches and affects wild life. *Marine Pollution Bulletin* 125: 535–540.
- BOGOYAVLENSKIY D. and SIGGNER A. 2004. Arctic Demography. In: N. Einarsson, J. Nymand Larsen, A. Nilsson, O. Young (eds.) AHDR (Arctic Human Development Report). Steffanson Arctic Institute, Akureyri: 21–25.
- BROWNE A.B., CRUPM P., NIVEN S.J., TEUTEN E.L., TONKIN A., GALLOWAY T. and THOMPSON R.C. 2011. Accumulations of microplastic on shorelines worldwide: sources and sinks. *Environmen*tal Science & Technology 45: 9175–9179.
- CÓZAR A., MARTÍ E., DUARTE C.M., GARCÍA-DE-LOMAS J., VAN SEBILLE E., BALLATORE T.J., EGUÍLUZ V.M., GONZÁLEZ-GORDILLO J.I., PEDROTTI M.L., ECHEVARRÍA F., TROUBLÈ R., and IRIGOIEN X., 2017. The Arctic Ocean as a dead end for floating plastics in the North Atlantic branch of the Thermohaline Circulation. *Scientific Advances* 3(4): e1600582.
- CZUBLA P. 1994. Pollution of the coast area of south Bellsund (Wedel Jarlsberg Land West Spitsbergen). *Wyprawy Geograficzne na Spitsbergen, UMCS*, Lublin: 161–168.
- DUNHAIME G. 2004. Economic Systems. In: N. Einarsson, J. Nymand Larsen, A. Nilsson, O. Young (eds.) (AHDR) Arctic Human Development Report. Steffanson Arctic Institute, Akureyri: 69–84.

- FOK L., CHEUNG P., TANG G. and CHIN LI W. 2017. Size distribution of stranded small plastic debris on the coast of Guangdong, South China. *Environmental Pollution* 220: 407–412.
- FORBES D.L. (ed.) 2011. State of the Arctic Coast 2010. Arctic Scientific review and outlook. IASC, LOICZ, AMAP, IPA, Helmholtz-Zentrum, Geesthacht: 176–178.
- GEYER R., JAMBECK J.R. and LAW K.L. 2017. Production, use, and fate of all plastics ever made. *Science Advances* 3(7): e1700782.
- HÉQUETTE A., RUZ M.H. and HILL P.R. 1995. The effects of the Holocene sea level rise on the evolution of the southeastern coast of the Canadian Beaufort Sea. *Journal of Coastal Research* 11(2): 494–507.
- HOORNWEG D. and BHADA-TATA P. 2012. What a waste, a global review of solid waste management. Urban Development Series Knowledge Papers. Urban Development & Local Government Unit, World Bank 15: 116pp.
- ICEPEOPLE 2015a. Briefs from Svalbardposten for the week of April 7, 2015. http://icepeople. net/2015/04/09/briefs-from-svalbardposten-for-the-week-of-april-7-2015/ – [online access 07.12.2016].
- ICEPEOPLE 2015b. Briefs from Svalbardposten for the week of Aug. 25, 2015. http://icepeople. net/2015/08/29/briefs-from-svalbardposten-for-the-week-of-aug-25-2015/ [online access 01.10.2017].
- ICEPEOPLE 2016a. Pushing Against The Ocean: In six years the Arctic coasts they're cleaning will again be full of trash is it worth the effort? http://icepeople.net/2016/08/01/pushing-against-the-ocean-in-six-years-the-arctic-coasts-theyre-cleaning-will-again-be-full-of-trash-is-it-worth-the-effort-plus-watch-trailer-for-upcoming-documentary/ [online access 07.12.2016].
- ICEPEOPLE 2016b. Land and sea sick: Four more reindeer pay ultimate price for garbage; how much are we willing to pay so they don't have to? http://icepeople.net/2016/09/14/land-and-sea-sick-four-more-reindeer-pay-ultimate-price-for-garbage-how-much-are-we-willing-to-pay-so-they-dont-have-to/ [online access 07.12.2016].
- ICEPEOPLE 2017a. Beasts of burden: Volunteers discover ultimate price wildlife pays for trash, want others to see the deadly entanglements. http://icepeople.net/tag/cleanup-cruise/ [online access 07.08.2017].
- ICEPEOPLE 2017b. In the bag: Far less garbage than normal found during governor's annual cleanup cruise. That's a bad thing. http://icepeople.net/2017/07/22/in-the-bag-far-less-garbagethan-normal-found-during-governors-annual-cleanup-cruise-thats-a-bad-thing/ [online access 10.08.2017].
- ICEPEOPLE 2017c. Going to the dogs: Volunteers sought for one-day and weekend trash cleanups in Isfjorden: project funding kennel repairs. http://icepeople.net/2017/07/17/going-to-the-dogsvolunteers-sought-for-one-day-and-weekend-trash-cleanups-in-isfjorden-project-funding-kennel-repairs/ [online access 10.08.2017].
- Intergovernmental Panel on Climate Change (IPCC). 2015: Climate Change 2014. In: Core Writing Team, Pachauri R.K. and Meyer L.A. (eds.) Synthesis Report. Contribution of Working Groups I, II and III to the Fifth Assessment Report of the Intergovernmental Panel on Climate Change. IPCC, Geneva: 151pp.
- ISLAM S.M. and TANAKA M. 2004. Impacts of pollution on coastal and marine ecosystems including coastal and marine fisheries and approach for management: a review and synthesis. *Marine Pollution Bulletin* 48: 624–649.
- JASKÓLSKI M.W., PAWŁOWSKI L. and STRZELECKI M.C. 2017. Assessment of geohazards and coastal change in abandoned Arctic town, Pyramiden, Svalbard. In: Rachlewicz G. (ed.), Cryosphere reactions in contrasting high-Arctic conditions in Svalbard. Institute of Geoecology

222

www.czasopisma.pan.pl

and Geoinformation A. Mickiewicz University in Poznań Polar Research Report, vol. 2, Bogucki wydawnictwo naukowe, Poznań: 41–29.

- JASKÓLSKI M.W., PAWŁOWSKI Ł. and STRZELECKI M. 2018. High Arctic coasts at risk case study of coastal zone development and degradation in Longyearbyen, Svalbard. Land Degradation & Development. https://doi.org/10.1002/ldr.2974
- KOBAYASHI N. 1985. Formation of thermoerosional niches into frozen bluffs due to storm surges. *Journal of Geophysical Research* 90: 11983–11988.
- KOBAYASHI N., VIDRINE J.C., NAIRN R.B. and SOLOMON S.M. 1999. Erosion of frozen cliffs due to storm surge on Beaufort sea coast. *Journal of Coastal Research* 15(2): 332–344.
- LANTUIT H., OVERDUIN P.P., COUTURE N.J., WETTERICH S., ARÉ F.E., ATKINSON D., BROWN J., CHERKASOV G., DROZDOVD D., FORBES D.L., GRAVES-GAYLORD A., GRIGORIEV M., HUB-BERTEN H.W., JORDAN J., JORGENSON T., ØDÉGARD R.S., OGORODOV S., POLLARD W.H., RA-CHOLD V., SEDENKO S., SOLOMON S.M., STEENHUISEN F., STRELETSKAYA I. and VASILIEV V. 2012. The Arctic Coastal Dynamics Database: A new classification scheme and statistics on arctic permafrost coastlines. *Estuaries and Coasts* 35(2): 383–400.
- LEONT'YEV I.O. 2003. Modeling erosion of sedimentary coasts in the western Russian Arctic. *Coastal Engineering* 47: 413–429.
- LIER M., AARVIK S., FOSSUM K., VON QUILLFELDT C., OVERREIN Ř., BARR S., HANSEN P.H. and EKKER M. 2010. Protected Areas in Svalbard-Securing Internationally Valuable Cultural and Natural Heritage. Norwegian Directorate for Nature Management 2010: 19 pp.
- LUTZ B. 2016. 992 Kilogramm Müll... und noch viel mehr. http://www.birgit-lutz.de/blog/2016/12/ 16/992-kilogramm-muell-und-noch-viel-mehr/ [online access 16.01.2017] (in German).
- OCEANWIDE EXPEDITIONS 2016. Clean Up Svalbard. https://oceanwide-expeditions.com/partner/ sval [online access 21.10.2017].
- OVERDUIN P.P., STRZELECKI M.C., GRIGORIEV M.N., COUTURE N., LANTUIT H., ST-HILAIRE-GRAVEL D., GÜNTHER F. and WETTERICH S. 2014. Coastal changes in the Arctic. *In*: Martini I.P., Wanless H.R. (eds.) *Sedimentary Coastal Zones from High to Low Latitudes: Similarities and Differences*. Geological Society, London, Special Publications 388: 103–129.
- OVEREEM I., ANDERSON R.S., WOBUS C.W., CLOW G.D., URBAN F.E. and MATELL N. 2011. Sea ice loss enhances wave action at the Arctic coast. *Geophysical Research Letters* 38(17): 1–6.
- PALM E. 2015. Paying to clean up Svalbard. http://svalbardposten.no/nyheter/paying-to-clean-upsvalbard/19.6250 [online access 07.12.2016].
- PRNO J., BRADSHAW B., WANDEL J., PEARCE T., SMITH B. and TOZER L. 2011. Community vulnerability to climate change in context of other exposure-sensitivities in Kugluktuk, Nanavut. *Polar Research* 11: 494–507.
- PROVENCHER J.F., GASTON A.J., MALLORY M.L., O'HARA P.D. and GILCHRIST H.G. 2010. Ingested plastic in a diving seabird, the thick-billed murre (*Uria lomvia*), in the eastern Canadian Arctic. *Marine Pollution Bulletin* 60: 1406–1411.
- RAVENS T.M., JONES B.M., ZHANG J., ARP C.D. and SCHMUTZ J.A. 2012. Process-Based Coastal Erosion Modeling for Drew Point, North Slope, Alaska. *Journal of Waterway, Port, Coastal,* and Ocean Engineering 138: 122–130.
- REIMNITZ E. and MAURER D.K. 1979. Effects of Storm Surges on the Beaufort Sea Coast, Northern Alaska. *Arctic* 32: 329–344.
- SELTENRICH N. 2015. New link in the food chain? Marine plastic pollution and seafood safety. *Environmental Health Perspectives* 123: 34–41.
- STANGE R. 2015. Sysselmannen removes garbage from Svalbard's beaches. https://www.spitsbergen-svalbard.com/2015/08/16/sysselmannen-removes-garbage-from-svalbards-beaches.html [online access 27.10.2017].

- SYSSELMANNEN 2012a. Svalbard Environmental Protection Fund. https://www.sysselmannen.no/ en/Svalbard-environmental-protection-fund/News/2012/07/Svalbard-environmental-protection-fund-/pdf [online access 03.02.2017].
- SYSSELMANNEN 2012b. Pollution regulation. https://www.sysselmannen.no/en/Toppmeny/About-Svalbard/Laws-and-regulations/; Regulations relating to persistent, bioaccumulative and toxic substances, waste and waste water and waste management fees in Svalbard [online access 27.10.2017].
- SYSSELMANNEN 2012c. The Svalbard Environmental Protection Act. https://www.sysselmannen. no/en/Toppmeny/About-Svalbard/Laws-and-regulations/; Act relating to the protection of the environment in Svalbard (Svalbard Environmental Protection Act) [online access 27.10.2017].
- SYSSELMENNEN 2015. Reiselivsstatisikk for Svalbard. www.sysselmannen.no/Documents/Syssemannendok/Trykksaker/Reisel.pdf [online access 12.08.2016].
- TEKMAN M.B., KRUMPEN T. and BERGMANN M. 2017. Marine litter on deep Arctic sea floor continues to increase and spreads to the North at the HAUSGARTEN observatory. *Deep–Sea Research* 120: 88-99.
- URBANEK A.K., RYMOWICZ W., STRZELECKI M.C., KOCIUBA W., FRANCZAK Ł. and MIROŃCZUK A.K. 2017. Isolation and characterization of Arctic microorganisms decomposing bioplastics. AMB Express 7: 148.
- VERMAIRE J.C., PISARIC M.F.J., THIENPONT J.R., COURTNEY-MUSTAPHI C.J., KOKELJ S.V. and SMOL J.P. 2013. Arctic climate warming and sea ice declines lead to increased storm surge activity. *Geophysical Research Letters* 40: 1–5.
- WRIGHT S.L., THOMPSON R. and GALLOWAY T.S. 2013. The physical impacts of microplastics on marine organism: A review. *Environmental Pollution* 178: 483–492.
- WESŁAWSKI J.M., WIKTOR J., ZAJĄCZKOWSKI M., FUTSAETER G. and MOE K.A. 1997. Vulnerability assessment of Svalbard intertidal zone for oil spills. *Estuarine, Coastal and Shelf Science* 44: 33–41, https://doi.org/10.1016/S0272-7714(97)80005-4
- WĘSŁAWSKI J.M. and KOTWICKI L. 2018. Macro-plastic litter, a new vector for boreal species dispersal on Svalbard. *Polish Polar Research* 39: 165–174.
- ZAGÓRSKI P. 2011. Shoreline dynamics of Calypsostranda (NW Wedel Jarlsberg Land, Svalbard) during the last century. *Polish Polar Research* 32: 67–99.
- ZAGÓRSKI P., RODZIK J. and STRZELECKI M.C. 2013. Coastal Geomorphology In: Zagórski P., Harasimiuk M., and Rodzik J. (eds.) The Geographical Environment of NW Part of Wedel Jarlsberg Land (Spitsbergen, Svalbard). Faculty of Earth Sciences and Spatial Management, Maria Curie-Skłodowska University, Lublin: 169–193.
- ZARFL C. and MATTHIES M. 2010. Are marine plastic particles transport vectors for organic pollutants to the Arctic? *Marine Pollution Bulletin* 60: 1810–1814.

Received 20 July 2017 Accepted 14 March 2018